## Asbestos Minerals Sites – Initial Screening

Conducted by North Carolina Division of Waste Management, in cooperation with US EPA Region IV and North Carolina Division of Public Health, Health Hazards Control Unit

A. SITE INFORMATION NC-11						
Historical Name	Cas Thomas Prospect					
Latitude / Longitude	35.984N -82.194	$\mathbf{W}$				
State, County, nearest City/Town	North Carolina, Yancey, Micaville					
Site Type	Mine		<u>x</u> Prospect		Occurrence	
Mineral reported	chrysotile		crocidolite	tremo	lite	
	amosite	_ <u>X</u>	anthophyllite	actino	olite	
B. INFORMATION	TION Conrad and others (1963, p. 27). USGS Topo: Micaville 7.5' Quadrangle					

B. INFORMATION	Conrad and others (1963, p. 27). USGS Topo: Micaville 7.5 Quadrangle
SOURCES	(7-1-87). USGS Orthophoto for Micaville Quad (4-5-99). Yancey Co.
(include publication date)	NCDOT road map (2005):
	http://www.ncdot.org/it/gis/DataDist/GISCountyMap_TIFs.html.

C. SITE AND AREA RECONNAIS	ANCE	Date of Site			
		Reconnaisance	<b>Aerial Photo Inspection</b>		
1. Was the site located and a site					
visit completed?	Yes	<u>x</u> No			
	(Please atta	ch a topographic m	nap print showing the site)		
2. Is the site property developed and					
in use of any kind?	Yes	<u>x</u> No, si	te is wooded / undeveloped		
3. Land use on site (check all that	Res	idential Co	mmercial Industrial		
apply) Re		creational (golf course, park, etc.)			
	Cons	struction or clearing	g in progress		
	Oth	er (please describe	below)		
4. Are there large areas of bare soil	Yes	(Please describ	e below)		
visible on the property?	<u>x</u> No				
5. Are there residences, apartments,	Yes	<u>x</u> No			
stores or businesses, or day care					
facilities on the site, or within 200	Please note	which, and describ	be the item and its location		
feet of it?	(relative to	the site) below.			
6. Where is the nearest residence,	<u>x</u> N/A	A (addressed at 5 al	oove)		
place of business, or place frequented					
by local residents located, in relation	(Place and distance/direction to site)				
to the site?					

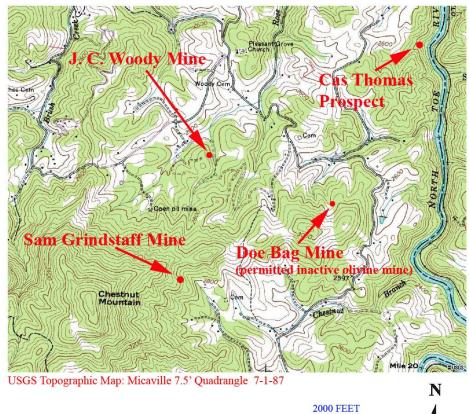
7. Are any physical barriers present (fences, gates) that prevent access?	Yes <u>x</u> No			
1	Description			
D. ADDITIONAL INFORMATION				
(Indicate by letter and number which topic the information supports)				
<b>A.</b> The site is located 5.5 air miles north of Micaville on the east side of State Road 1315 on the west				
side of the North Toe River.				
<b>C1- C6.</b> Examination of aerial photography (4-5-99) of the site indicates the area is wooded and undeveloped. The nearest residence is about 700 feet northwest of the mine.				

## **Directions to Prospect:**

(From Conrad, 1963, p. 27)

This prospect occurs on a farm about 5.5 miles north of Micaville. It can be reached by traveling on SR 1308 for 7.6 miles north of Micaville to SR 1315. Turn northeast onto SR 1315 and follow this road for 1.2 miles to a farm house. The deposit is located about 1000 feet southeast of the house near the North Toe River.

## Cas Thomas Prospect Yancey County



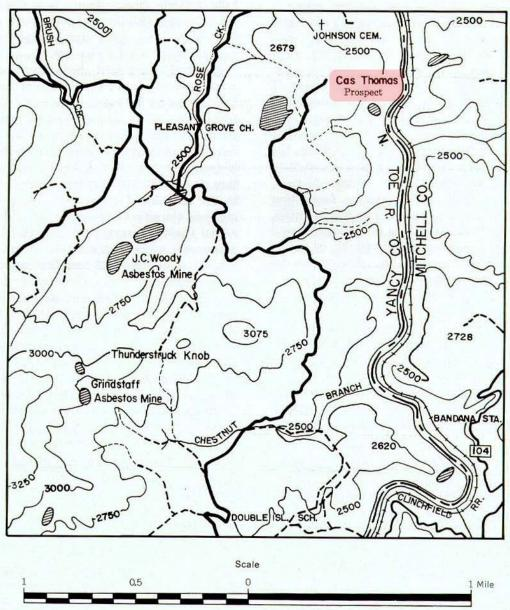



Scale



USGS Orthophotoquad: Micaville 7.5' Quadrangle 4-5-99

## From Conrad and others (1963, p.28)





MAP SHOWING LOCATION OF ASBESTOS MINES IN THE BRUSH CREEK AREA, YANCEY CO., N. C.